
### Corona Trails Masterplan Phase II

City Council Meeting City of Corona | 5/17/2023



#### **PROJECT BACKGROUND**



- 2019 Trails Master Inventory Collect and Catalogue
- 2021 Trails Master Plan, Phase 1 Concepts and Standards
- 2022 Trails Master Plan, Phase 2 Refine and Prioritize

# alta

### **VISION & GOALS**

- Vision: The Trails Master Plan will improve connectivity to local destinations, close gaps in our trail system and increase safety and accessibility to open spaces.
- Goals:
  - Making Corona the City of Trails
  - Preserving & Improving Trail Access
  - Accommodating Needs of Various Trail Users & Stakeholders
  - Proposed Trail Analysis & Prioritization
  - Standards, Maps, & Implementation
  - Partner Jurisdiction Coordination

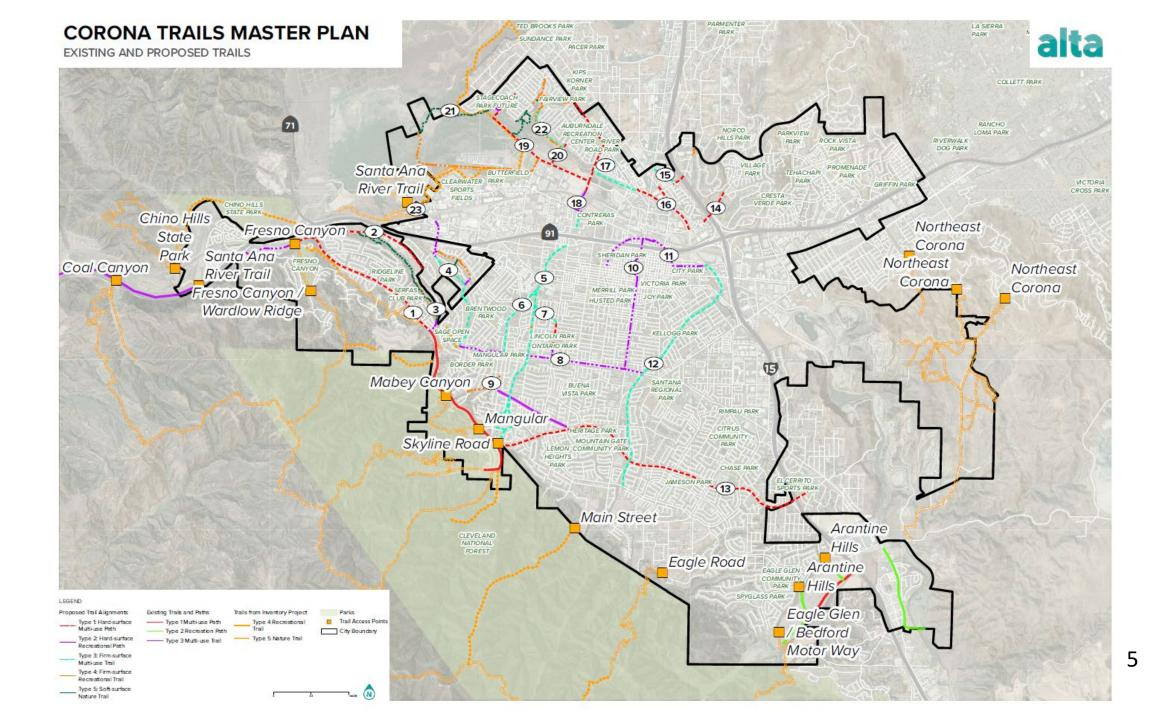


### **CURRENT STATE OF TRAILS & OPPORTUNITIES ANALYSIS**

- Trails Master Inventory
- Trails Master Plan Phase 1
- Adjacent / Previous Plans
- Existing and Proposed Trails
- Like Cities Research
- Trail Prioritization
- Impact Analysis

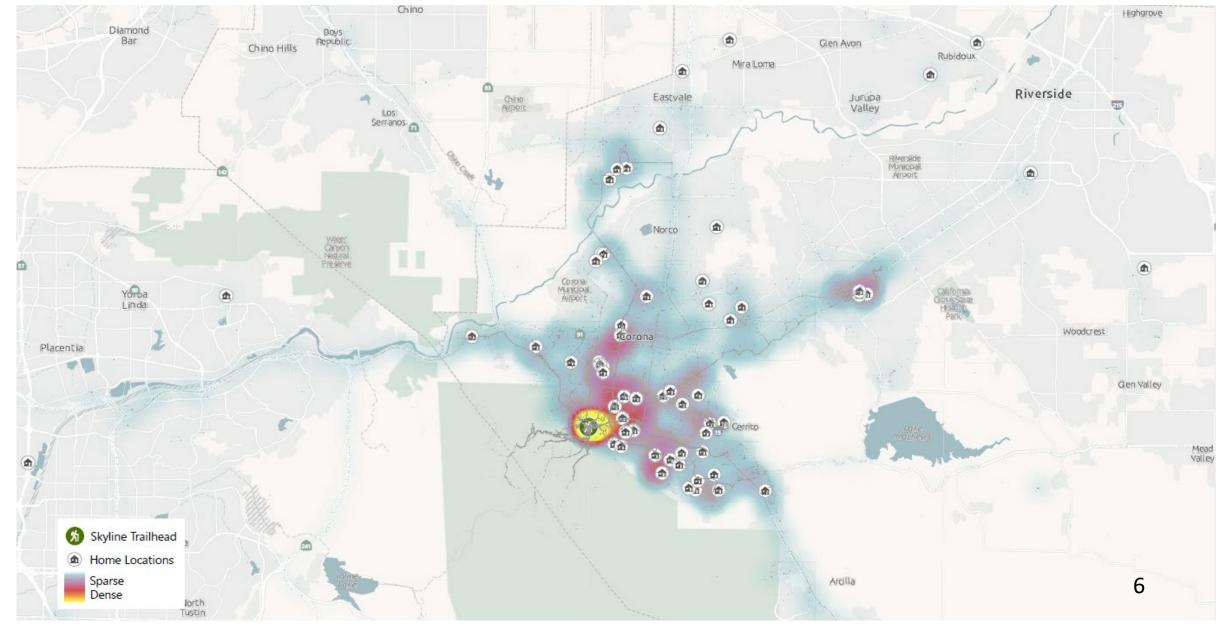


alta



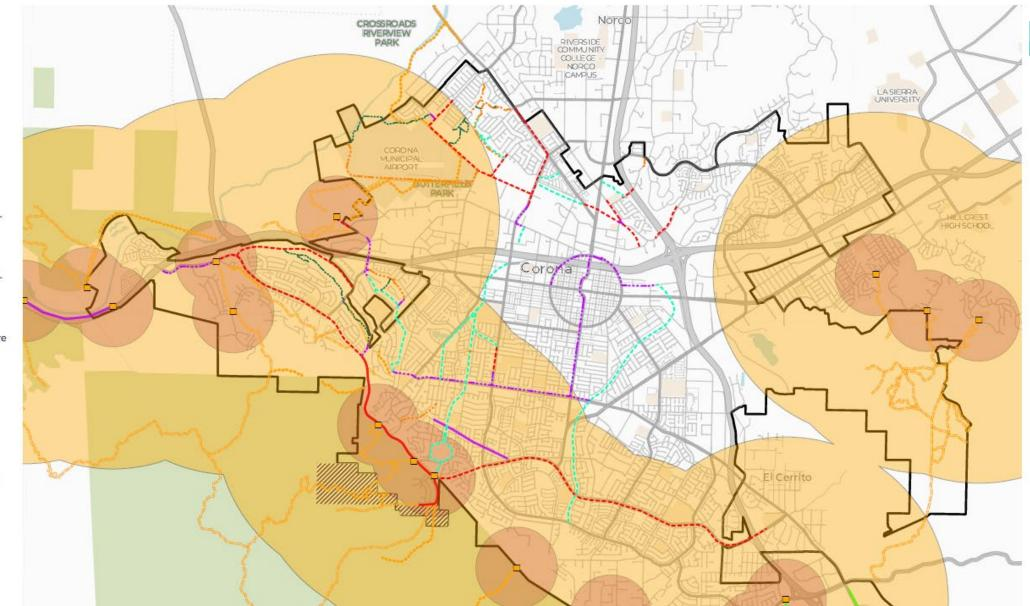
#### **ORIGIN & DESTINATION ANALYSIS**

## alta



#### CURRENT STATE OF TRAILS COVERAGE GAP ANALYSIS





Visitors can access Bedford Motorway via the Eagle Glen Golf Course. However, most visitors access the Motorway through the private 7 McMililan Property.

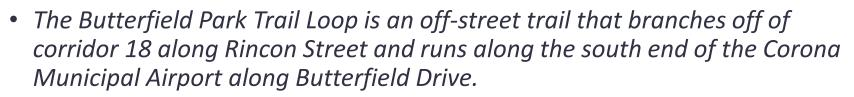
#### **#5 Sixth Street to Skyline Multi-use Trail Connection**



• This trail again crosses much of the city and thus provides a meaningful connection for many communities in the area. This trail also connects with other proposed trails and thus, would serve as an important path



#### **# 21-Butterfield Park Loop**





#### **Proposed Trail Alignments**

--- Type 1: Hard-surface Multi-use Path -Class 2 ---- Type 2: Hard-surface Recreational Path ---Class 3

**Existing Bike Facilities Destinations & Connections** Park


Public Facility

Type 3: Firm-surface Multi-use Trail

Type 4: Firm-surface Recreational Trail

---- Type 5: Soft-surface Nature Trail

Urban Trail



0 250 500 ft



9

#### **OUTSIDE JURSIDICTION COORDINATION**

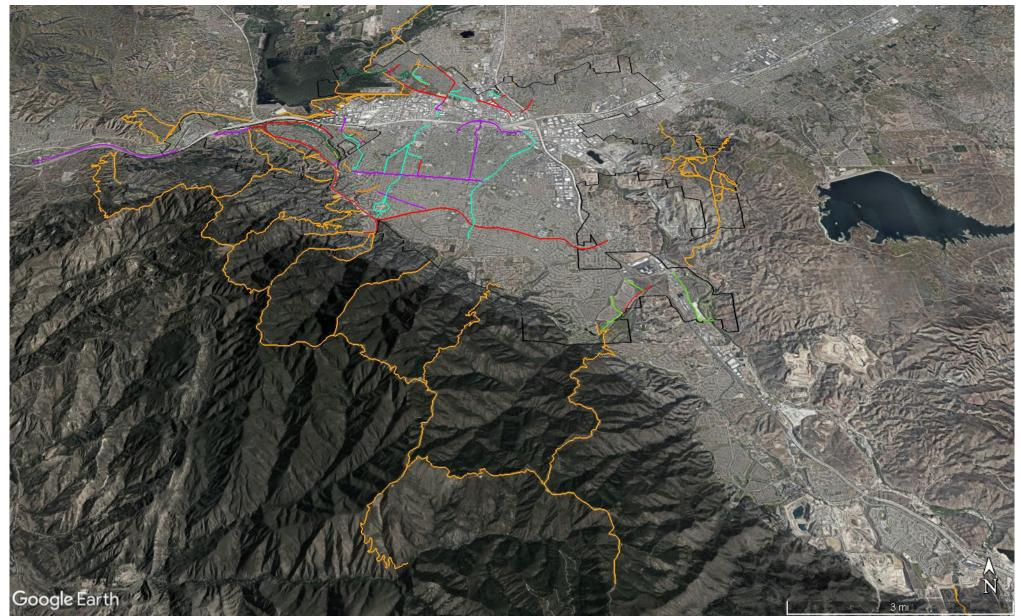


- Agency's Needs and Perspectives
- Property Lines
- Governing Plans
- Easements
- Maintenance
- Formal Access Points



#### **CLEVELAND NATIONAL FOREST**





#### **ADDITIONAL AMENITIES / LIKE CITIES**



- Altadena, Laguna Beach, Riverside, Santa Clarita, & Temecula
- Programs, parking, fees, facilities, volunteers, signage, etc.



Above: Other than the Eaton Canyon Nature Center and trailhead, most of the trailheads in Altadena do not have any amenities, such as this location which only has a signpost for the Altadena Crest Trail. Below: The Altadena Crest Trail is accessible from several trailheads in the community and has signage and maps at key points.





trailhead.

# alta

### **TRAILS WORKING GROUP**

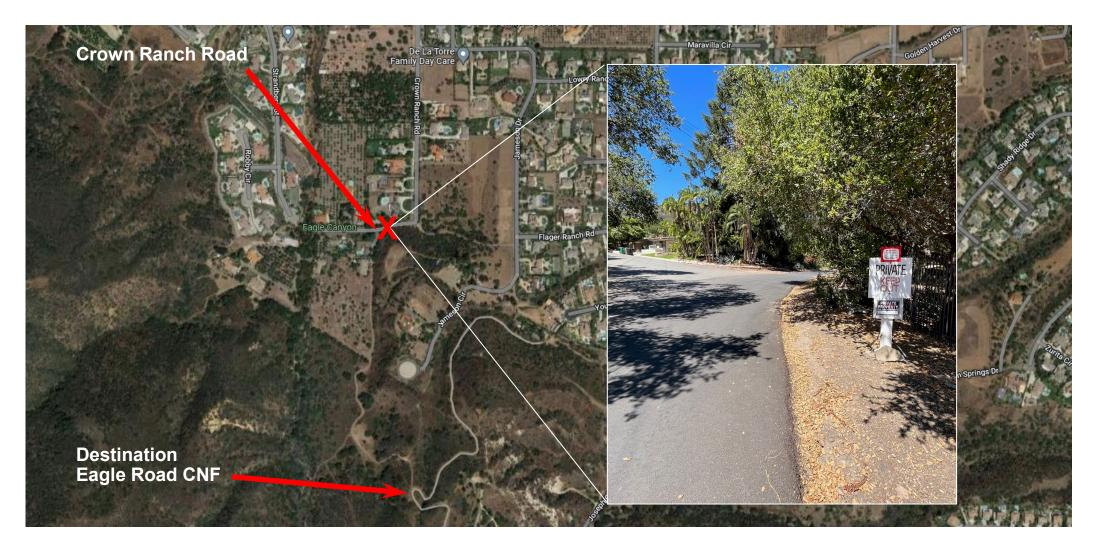
- Bureaucratic Overlays
  - Ownership & access
  - Coordination & clarity
  - Diverging goals & capacity
- Skyline/Bedford/Eagle Access
  - Private Property / Outside Agency Ownership
  - TWG Priority Trails
- Trail Safety
  - Conflicts w/ cyclists, hikers, dogs, motorcycles, e-cycles, speeds...
  - Parking / evening safety
- Indigenous History
  - Acknowledgements
  - Education
- Trailheads General
  - Verify Phase 1 trailheads
  - Improved wayfinding
  - Maps, parking, water, restrooms...



TWG Meeting



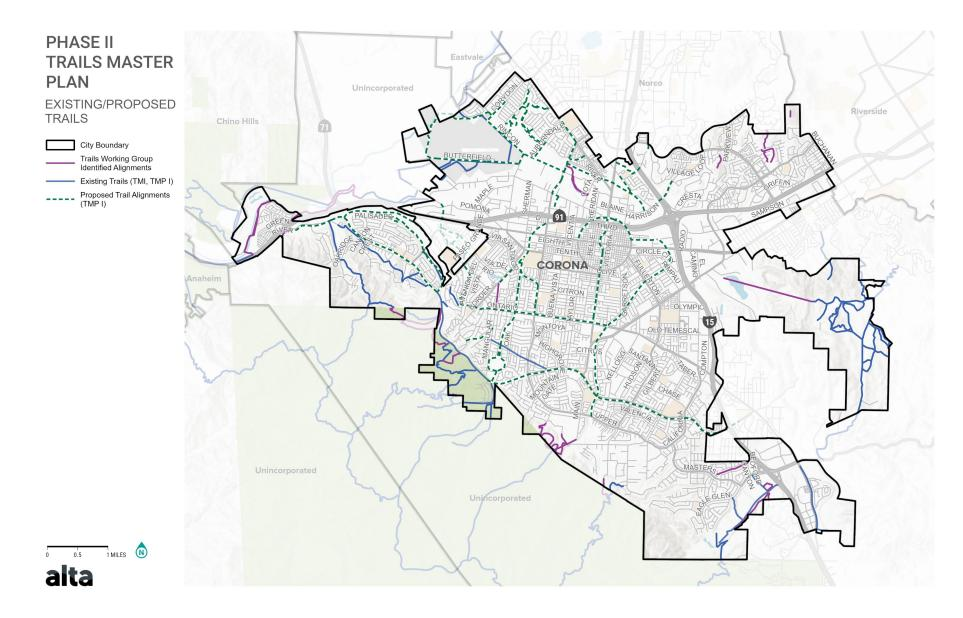












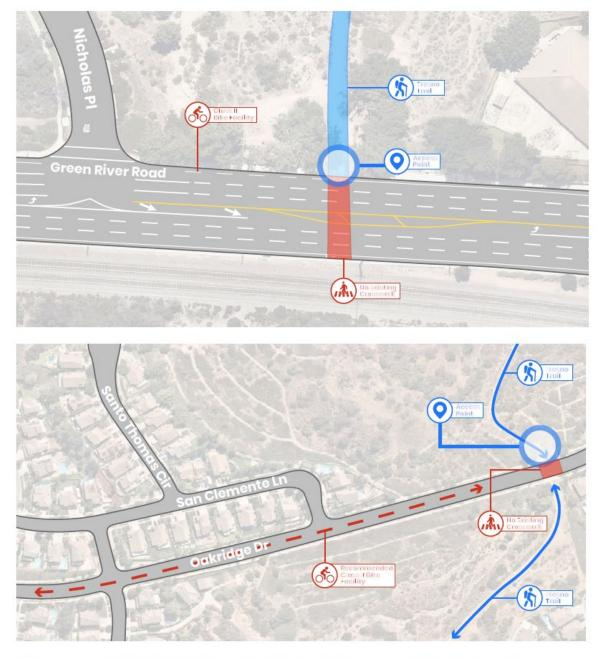
#### **EAGLE ROAD**





Accessing the trail from Crown Ranch Road via Jameson Circle requires trespassing on private property.

#### **FRESNO CANYON**



alta

The access point at Green River Road (above) is less comfortable for active transportation users and has less parking than the Oakridge Drive access point (below).

#### **TRAIL PRIORITIZATION – INDICATORS & WEIGHTING**



#### • Implementation

- Within City ROW
- Feasibility
- Costs & Maintenance
- Access & Equity
  - Improved Access for Underserved Areas
  - Improves Access for Disadvantaged Communities
  - Connectivity (up to 1 mile)
    - Key Destinations
    - Parks & Open Space
    - Public Transit Network
    - Existing/planned Active Transportation Network
  - Available / planned parking
- Safety
  - Level of Traffic Stress
  - Collision History (up to ½ mile)
  - Crime (up to ¼ mile; if available)

- User Experience
  - Slopes
  - Trailheads & signage
  - Planned / existing facilities
  - Viewsheds
  - Existing shade
- Community Support
  - Trails Working Group Input
  - Community Identified Need (survey, meetings, comments)
- Others
  - Discussion

## Thank you!

Moses Cortez

Facilities, Parks, and Trails Manager

moses.cortez@coronaca.gov

Tim Bevins Alta Planning + Design timbevins@altago.com

Anne K. Turner Director of Community Services anne.turner@coronaca.gov

WWW.TRAILS.CORONACA.GOV