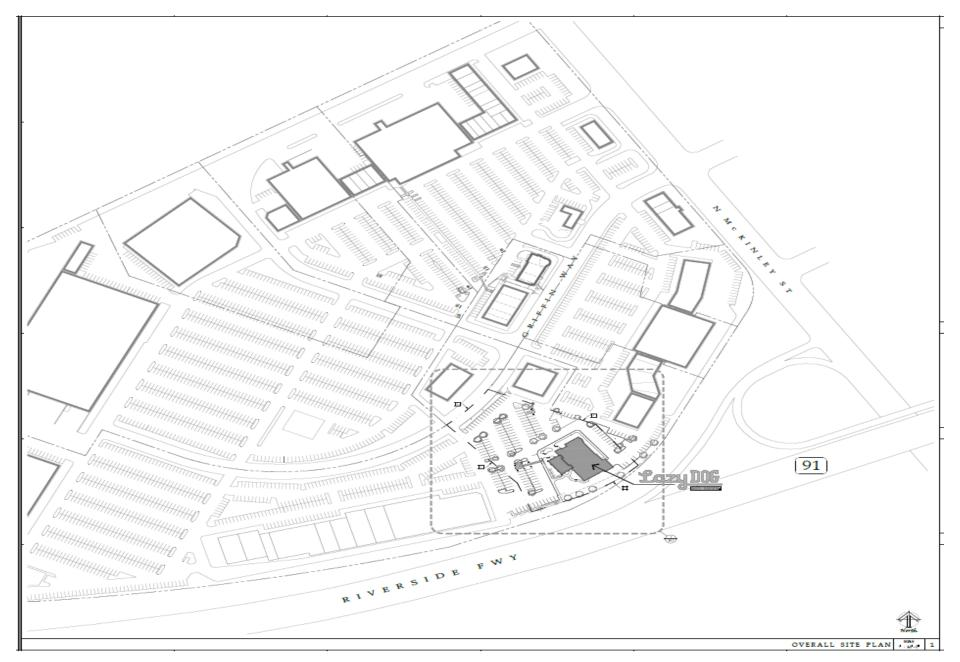
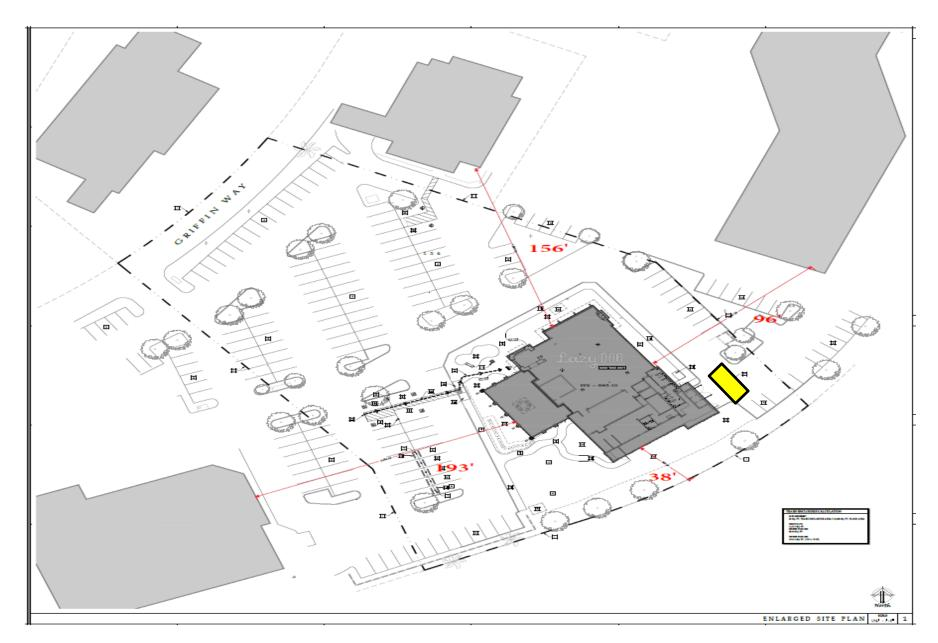
AERIAL & ZONING MAP



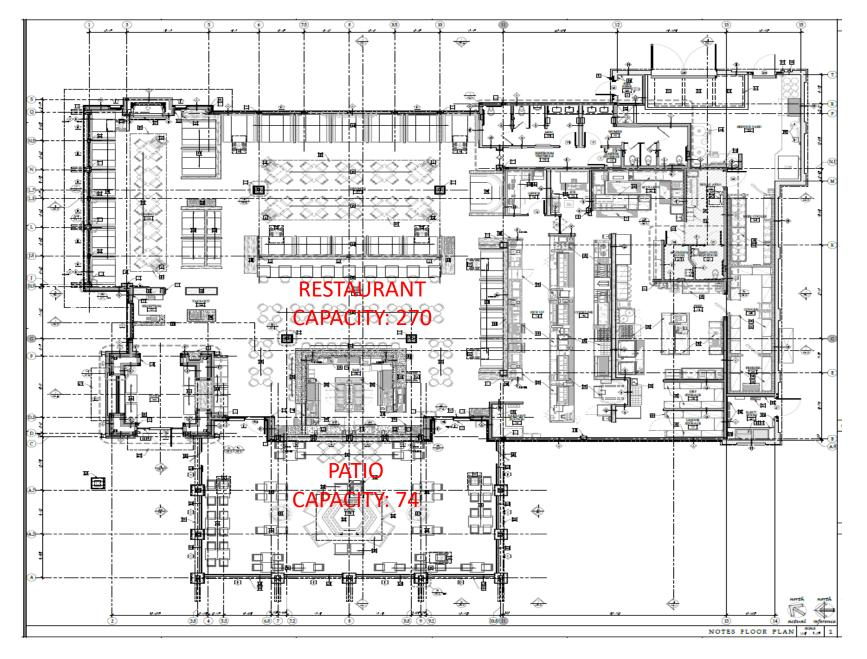
SR SC: Sub-Regional Shopping Center of the Northeast Corona Specific Plan (SP81-2) SC: Support Commercial of the Northeast Corona Specific Plan (SP81-2) HDR-22: High Density Residential of the Northeast Corona Specific Plan (SP81-2), Planning Area 22 HDR-23: High Density Residential of the Northeast Corona Specific Plan (SP81-2), Planning Area 23



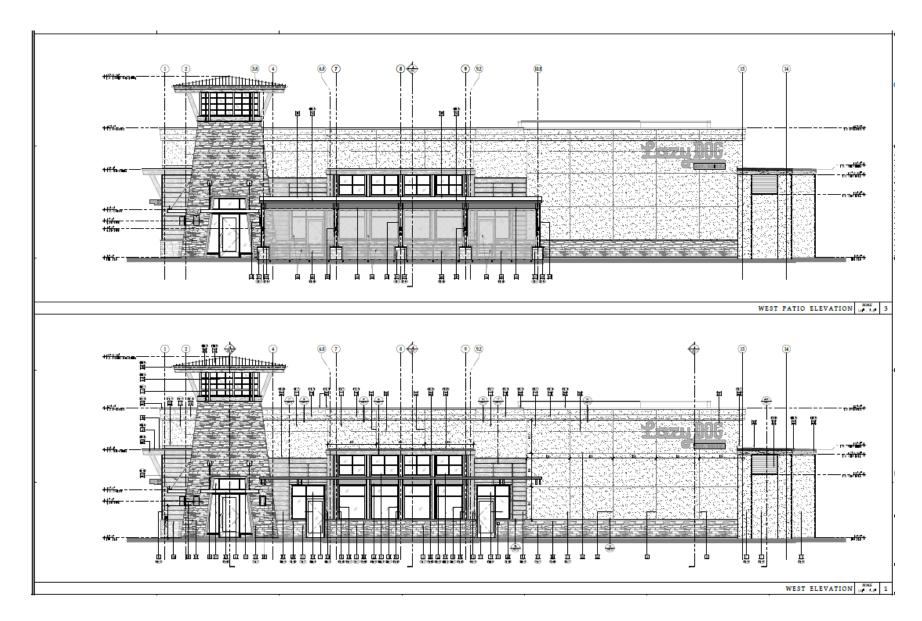
SITE PLAN



ENLARGED SITE PLAN



FLOOR PLAN



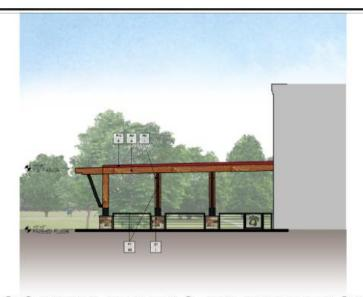
ELEVATION PLANS











SOUTH PATIO ELEVATION



